

Open Data Service

Arvi Leino City of Turku 27.11.2019

Overview

- City's central administration provides centralized support service for opening data and utilizing open data.
- The open data support service promotes open government principles, interoperability ja open cooperation.
- Activity is based on multiple strategies.





Turku City Strategy

(quotes from)

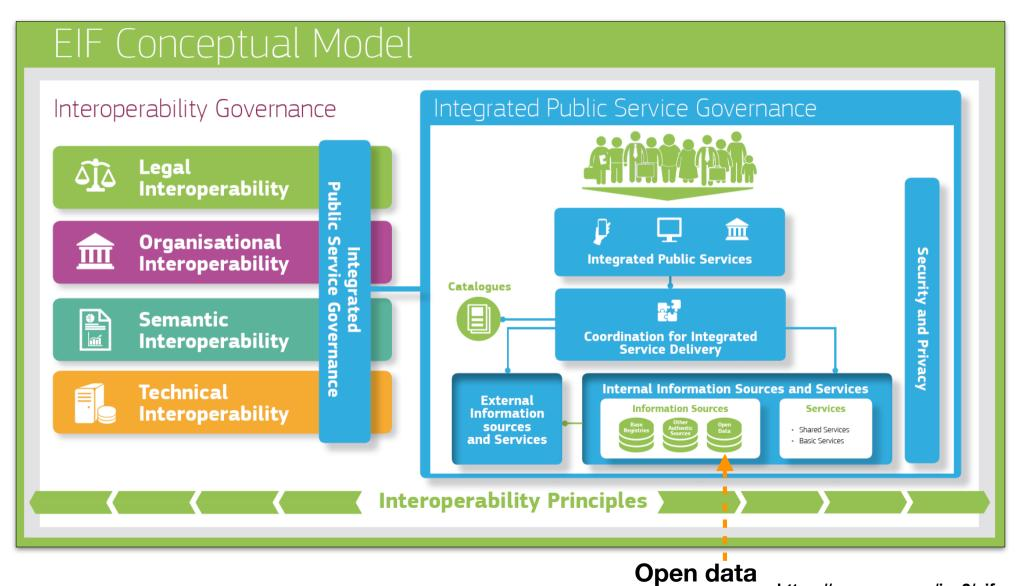
Transparent evaluation keeps us on the right track

Decision making will be transparent and consistent. When it comes to increasing transparency, open data brings new opportunities, and Turku aims to be at the international forefront in the utilisation of these opportunities.

Turku creates well-being and activates

By developing our information management, we are also promoting transparency and new kinds of business as we make our databases available to citizens and companies. The city's aim is to be an international forerunner in the digital platform economy that is based on the utilisation of data.

Interoperability



Open Data Examples

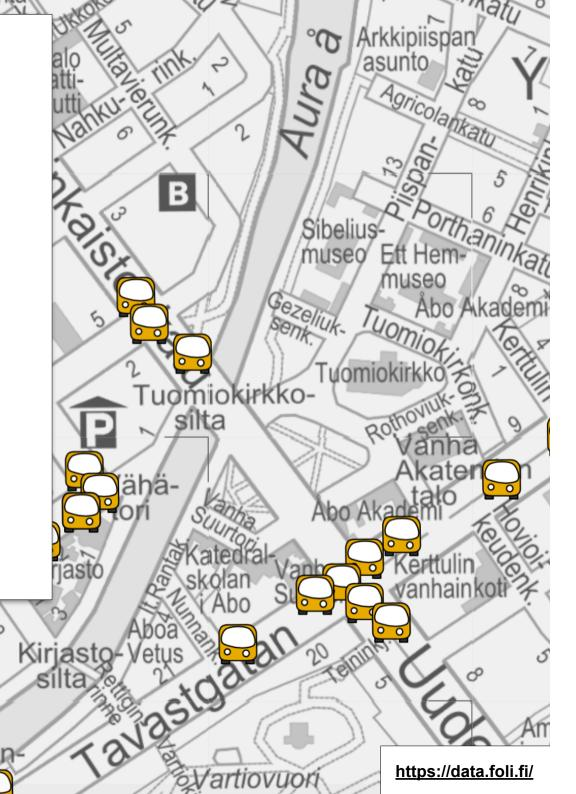
TSJL - transit API

data.foli.fi provides programmatic query interface to Turku region mass transit system's vehicle information and timetable data. The interface provides both static and realtime estimates about current status on mass transit system.

The API interface is open and available for everyone. There is not registration required, but of course it's assumed that utilizing the interface is appropriate and doesn't cause excessive burden on backend systems.

The interfaces provides two data sources:

- **GTFS** provides static planning data about stops, lines and theirs planned timetables
- **SIRI** provides real time data about vehicle locations and estimates of near term expected timetables.



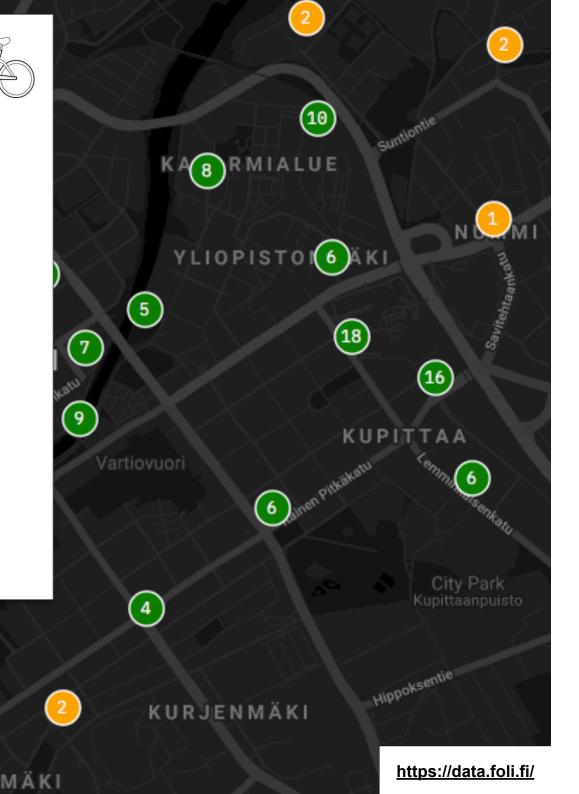
TSJL - transit API

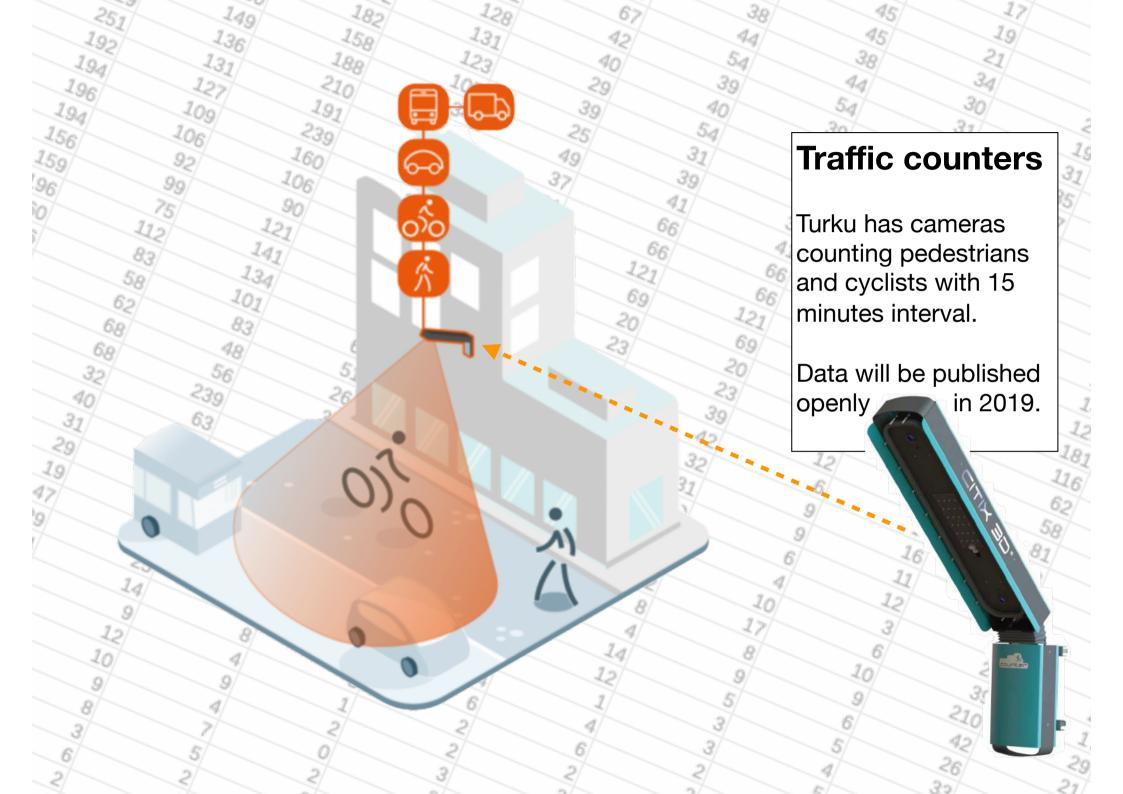
data.foli.fi provides programmatic query interface to Turku region mass transit system's vehicle information and timetable data. The interface provides both static and realtime estimates about current status on mass transit system.

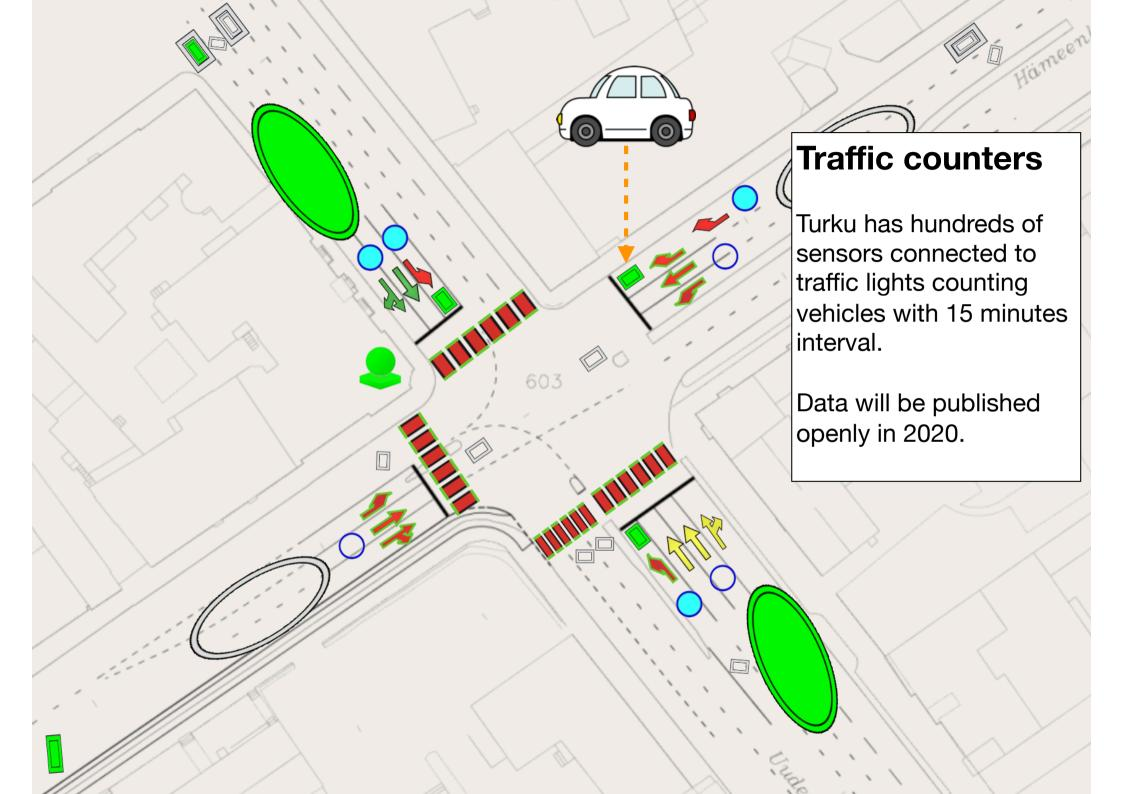
The API interface is open and available for everyone. There is not registration required, but of course it's assumed that utilizing the interface is appropriate and doesn't cause excessive burden on backend systems.

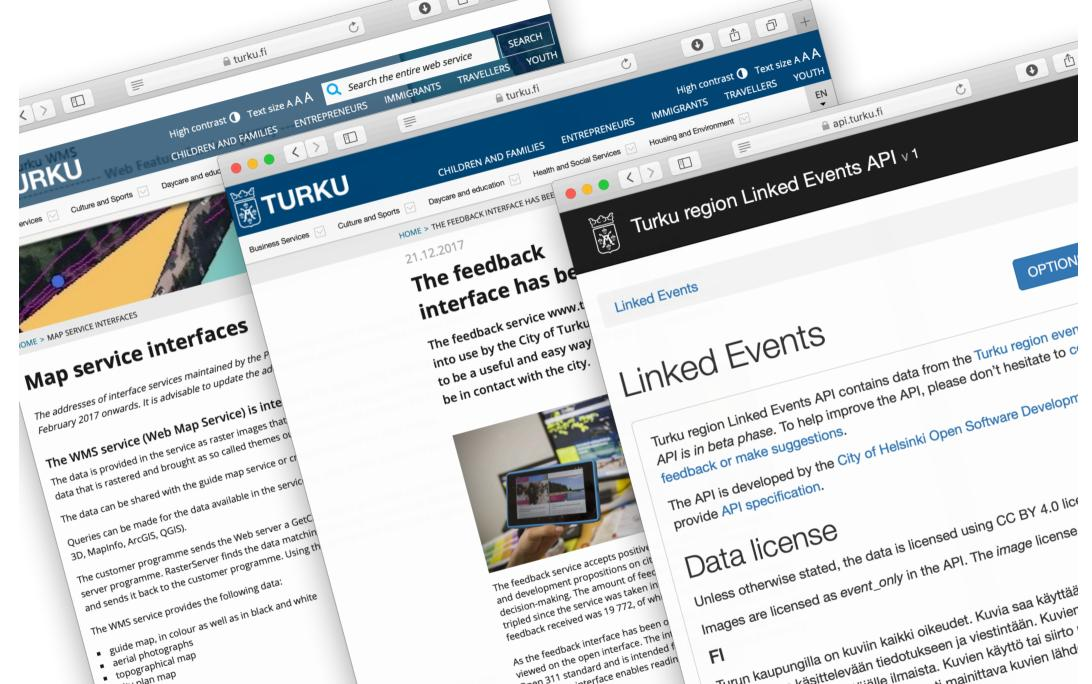
The interfaces provides two data sources:

- **GTFS** provides static planning data about stops, lines and theirs planned timetables
- **SIRI** provides real time data about vehicle locations and estimates of near term expected timetables.









Open 311 standard and is intended f

residents.

more information.

Examples:

system. The interface enables readin

Giving feedback is possible. Please co

· aerial photographs

city plan map master plan landownership map

bus routes cycling paths

city districts

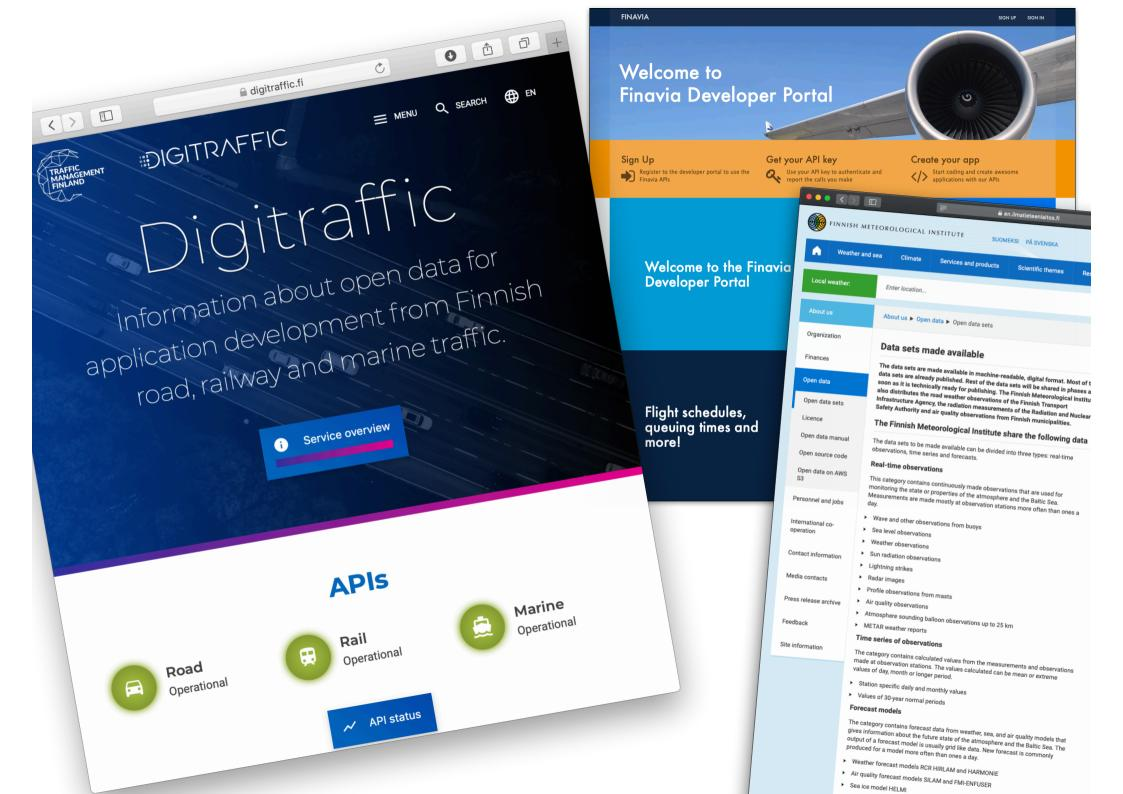
topographical map

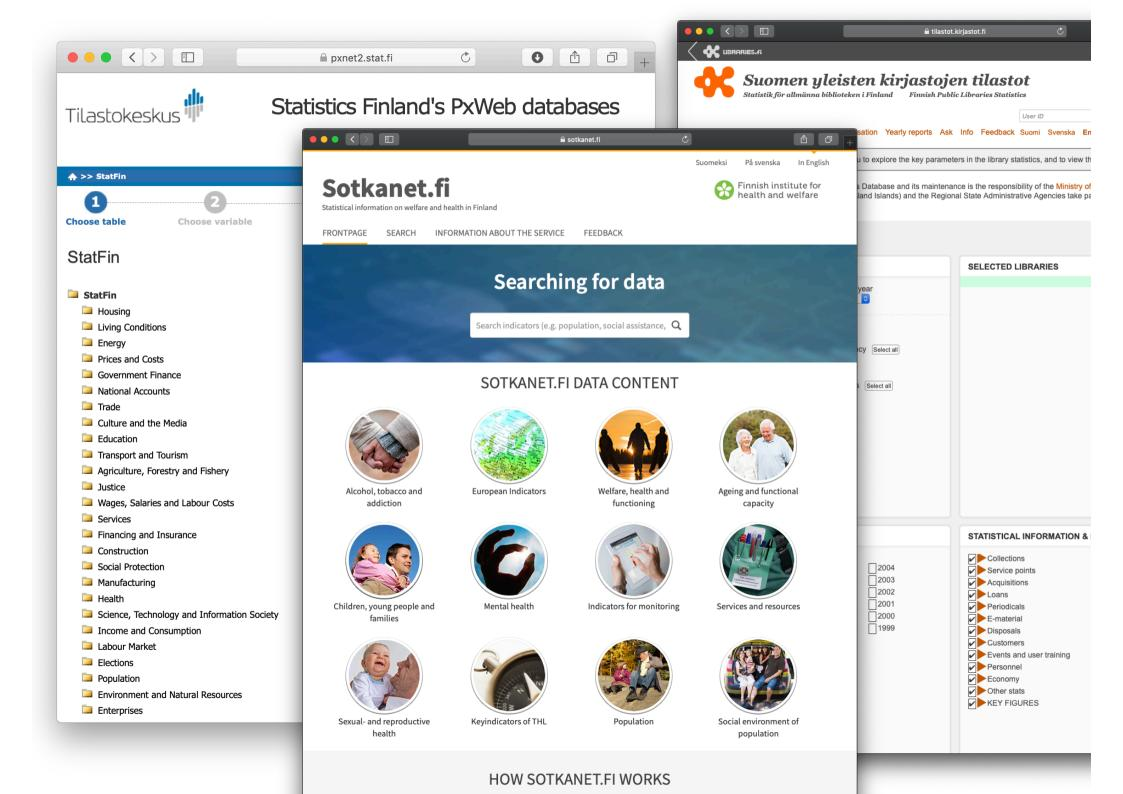
The address of the WMS service: https://opaskartta.tu

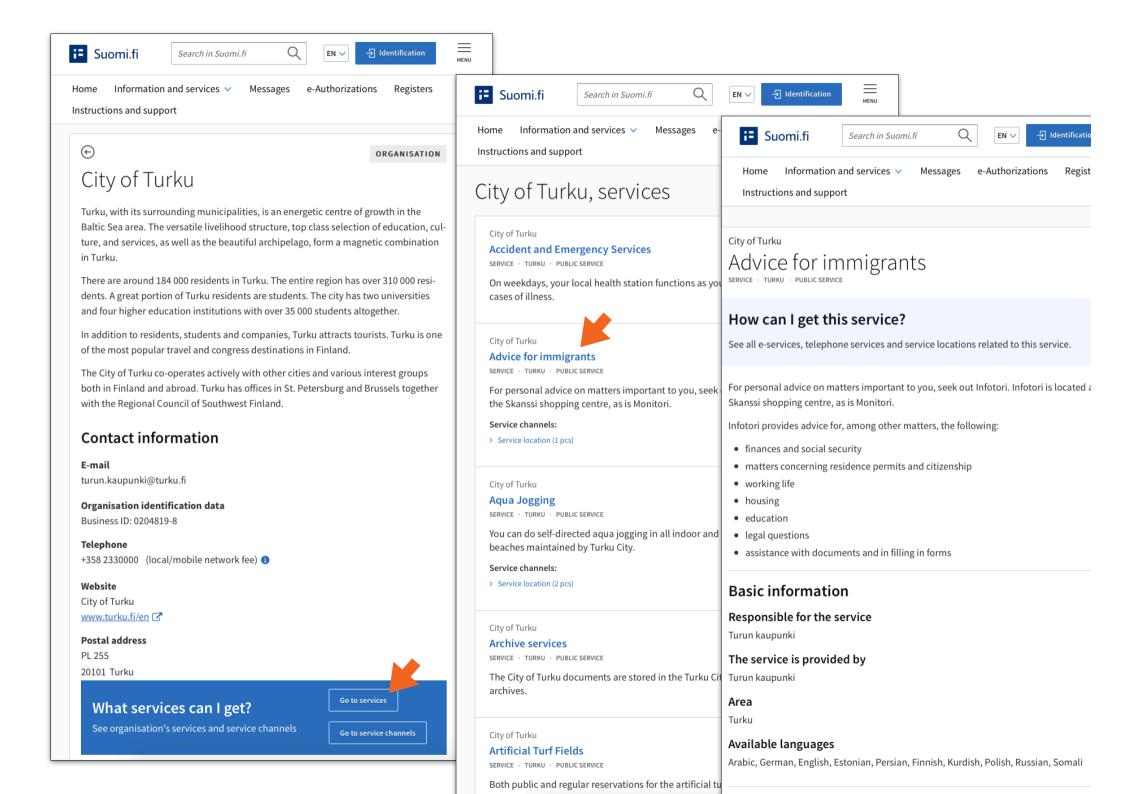
Turun kaupungilla on kuviin kaikki oikeudet. Kuvia saa käyttää tapahtumaa käsittelevään tiedotukseen ja viestintään. Kuvier tarkoitukseen on käyttäjälle ilmaista. Kuvien käyttö tai siirto Kuvia käytettäessä on ehdottomasti mainittava kuvien lähd

Times of feedback: https://apitus

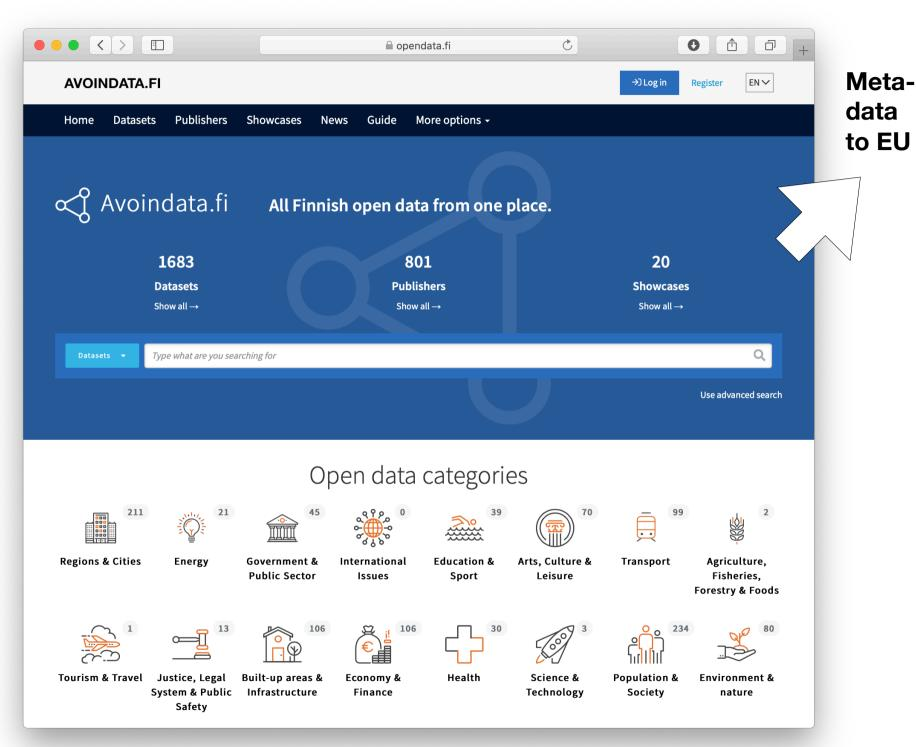
& cotod äger alla rättigheter till bilderna. Bilder får anvä

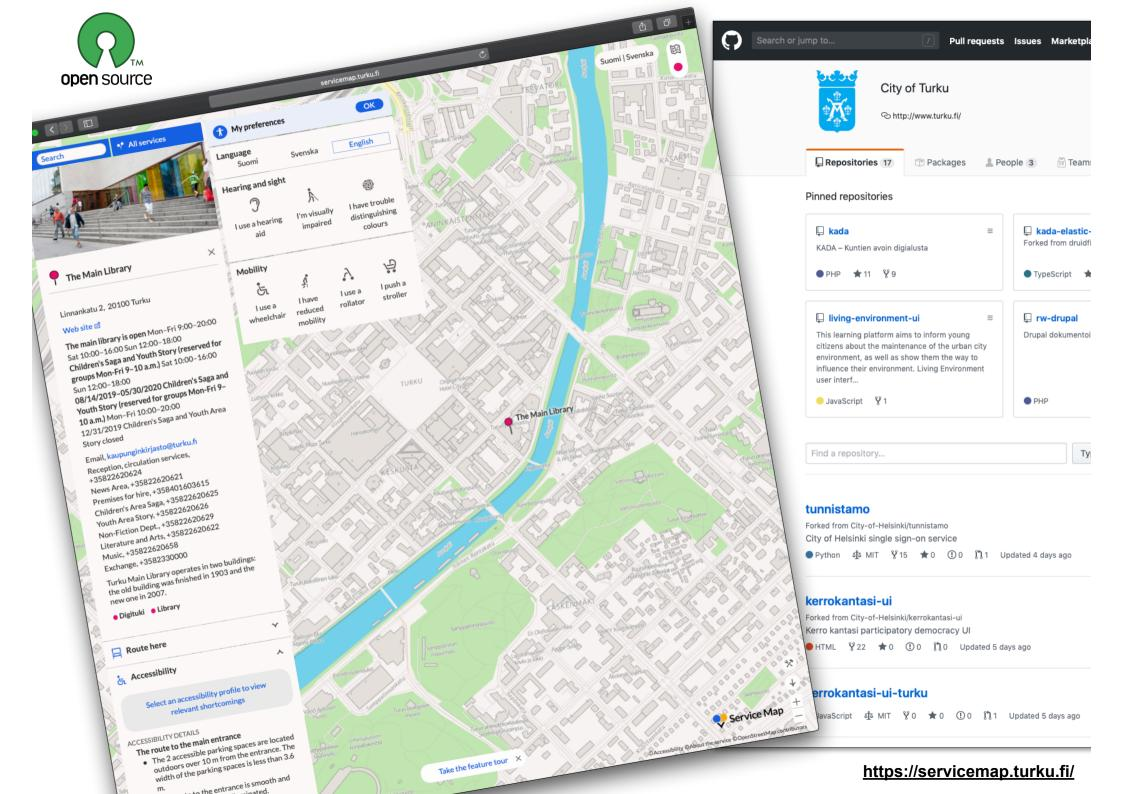














Thank you!

You can reach us via email opendata@turku.fi







Principles for Data Economy















LEARN

EU2019.FI







